

HOTEL

# LACAMINERA

CLUB DE CAMPO

## AERODROME - TECHNICAL DATA SHEET

OACI code: LENE-CIUDAD REAL

#### 1. PLACE/NAME INDICATION / USE OF THE AERODROME

"La Caminera" aerodrome"

"Use: restricted to private and daytime visual use"

#### 2. GEOGRAPHICAL AND ADMINISTRATIVE DATA FOR THE AERODROME

ARP: N 38° 40′ 10,993 "W 3° 18′ 12,407" W"

Elevation: 766 m

Classification key: 2B

Reference temperature: 33.73°C

**Magnetic declination:** 

Date: 01/01/2015

**Declination 53' [West]** 

Secular Variation 7.2' [East]

AD management: Promociones SAGEMAR S.A.

AD type: restricted use

Address: Camino de Altamar, s/n, 13740 Torrenueva, Ciudad Real

TEL: +34 926 34 47 33

**Observations:** 

#### 3. RESCUE AND FIRE-EXTINGUISHING SERVICES

Fire category: FIRE CAT 3

Rescue equipment: yes

**Observations:** 

## 4. RUNWAY PHYSICAL SPECIFICATIONS

#### **Measurements:**

Runway	Orientation	DIM (m)	PSN THRESHOLD	THRESHOLD ELEV (m)	Strip (m)	PCN runway
08	MAG: 079°	1400x23	38°40′ 6,59″ N 3°18′ 38,71″W	779,10	1520x80	Concrete PCN 20/F/B/X7/T
26	MAG: 259°	1400x23	38°40′ 16,06″ N 3°17′ 42,05″ W	779,59	1520x80	Concrete PCN 20/F/B/X7/T

## **Observations:**

#### **Profile**

■ Lengthwise: descending incline of 2% for the first 710 m of runway (from left to right) and an ascending incline also of 2% for the remaining 690 m.

■ Crosswise: 1.5% gabled

## **Strip**

Length: 1520 mWidth: 80 m

■ Inclines: same as adjacent runway

■ Pavement type: the same as the adjacent runway

## 5. DECLARED DISTANCES

RWY	TORA (m)	TODA (m)	ASDA (m)	LDA (m)
08	1400	1400	1400	1400
26	1400	1400	1400	1400

## 6. DETAILS OF THE MOVEMENT AREA

#### **Platform**

■ Length: 30 m■ Width: 70 m

■ Pavement: concrete

■ Strength: PCN 20/F/B/X7/T

■ Parking positions: 2

## **Taxiing runways**

Length: 54 mWidth: 14 m

Pavement: the same as the landing strip it servesStrength: the same as the landing strip it serves

Lengthwise incline: 1.5%Crosswise incline: 1.5% gabled

■ Test positions: NO

Observations:

#### 7. VISUAL ASSISTANCE

## Taxiing guide systems:

## Runway signage

- Runway threshold: yesRunway designator: yes
- Runway axis: yesRunway edge: no

#### Signage for taxiing runway

- Street axis: yesStreet edge: yes
- Taxiing waiting point: yes

## **■** Wind cone: yes

Observations:

#### 8. ATS AIR SPACE

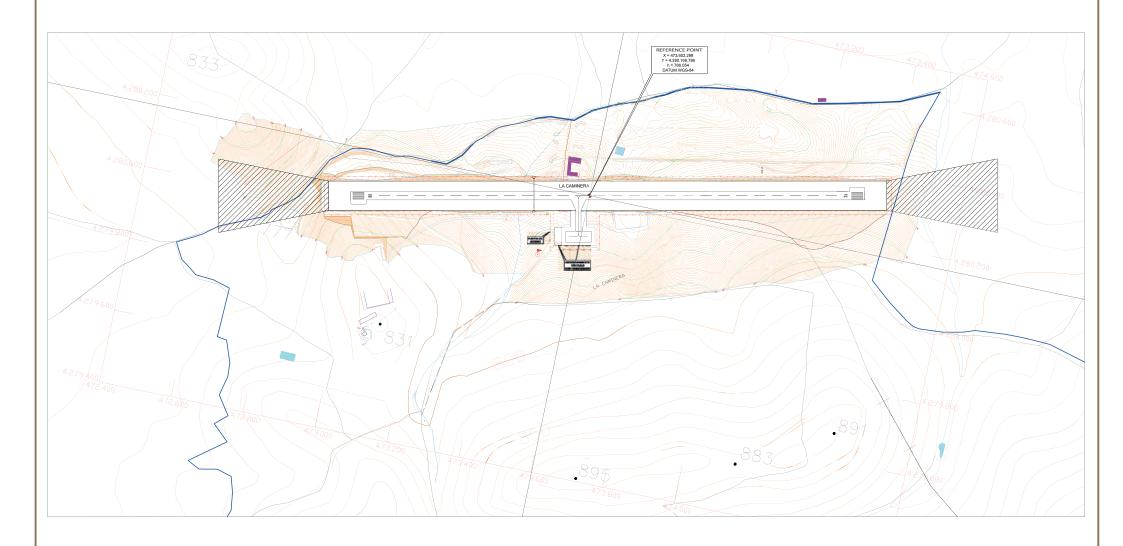
## FIR: Madrid / Madrid / Aerial space class: G / Flight information service up to FL150

Class	Type of flight	Separation provided	Services provided	Speed limitations	Radio communication requirements	Subject to ATC authorisation
G	IFR	None	Flight information service	250 kt IAS below FL100	Continued in both directions	NO
	VFR	None	Flight information service	250 kt IAS below FL100	NO	NO

## 9. FLIGHT PROCEDURES

#### N/A

#### **Observations:**





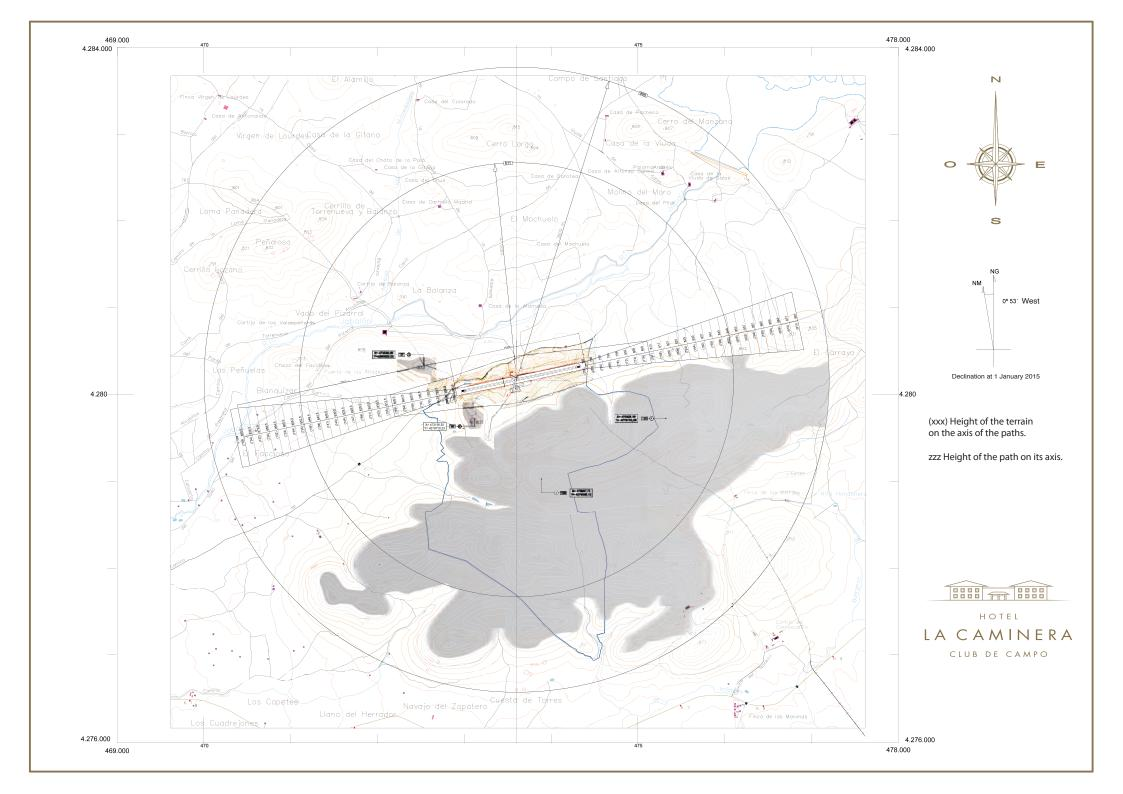
	TORA	TODA	ASDA	LDA
RUNWAY 08	1400 m.	1400 m.	1400 m.	1400 m.
RUNWAY 26	1400 m.	1400 m.	1400 m.	1400 m.

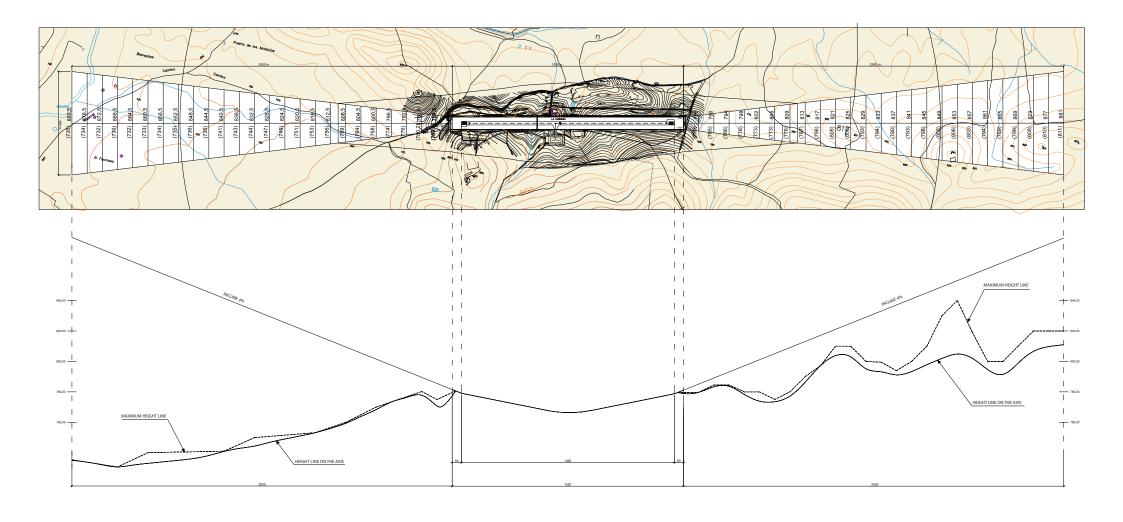






Graphic Scale



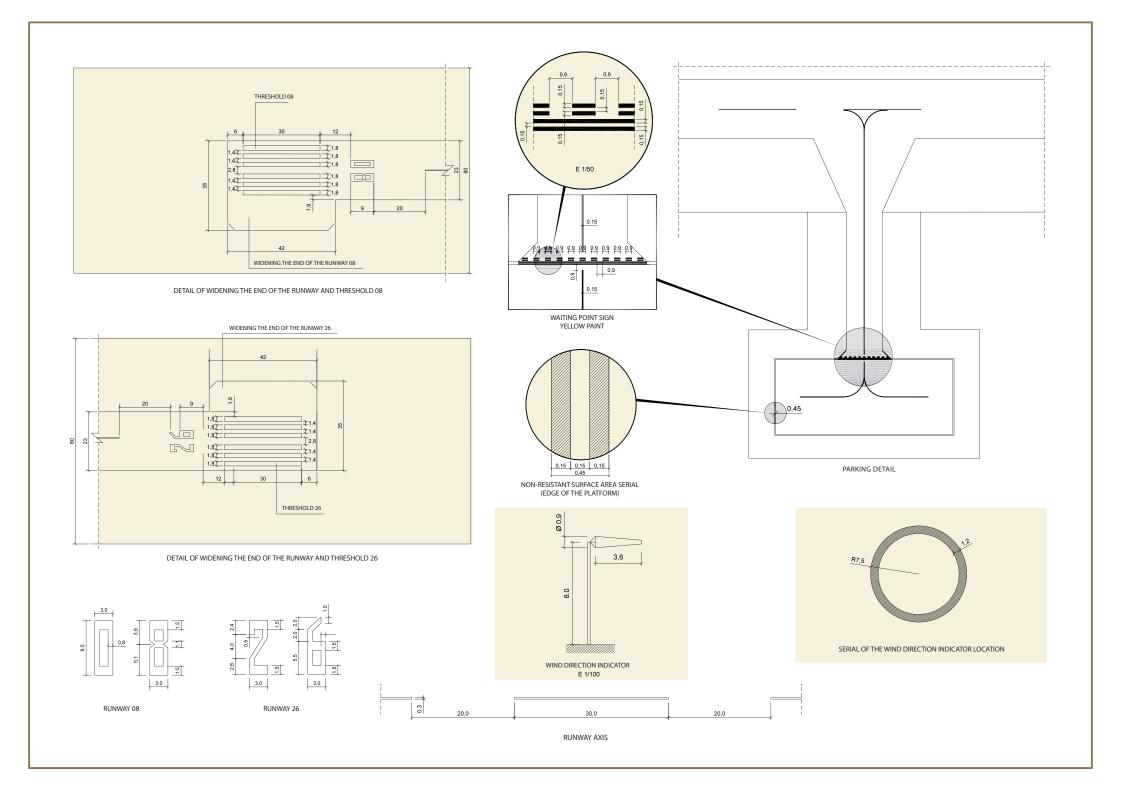


(xxx) Height of the terrain on the axis of the paths.

zzz Height of the path on its axis.











Tel. +34 926 344 733 hotelca@salleshotels.com - www.hotellacaminera.com